Local Coastal Plan Workshop

The Sea Ranch November 17, 2019 12 PM - 2 PM

Cecily Condon
Planner III
Permit Sonoma

Gary Helfrich
Planner III
Permit Sonoma

Jane Riley Comprehensive Planning Manager

Permit Sonoma



Agenda

Welcome

Staff Presentation (30 Minutes)

- Project timeline and process
- What is a Local Coastal Plan?
- Purpose of the Local Coastal Plan Update
- 2015 Preliminary Draft- Review
- Public Review Draft

Public Comment/Questions (60 Minutes)

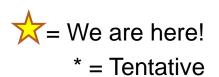
Closing Statements (10 Minutes)

Recap and next steps

Project Timeline

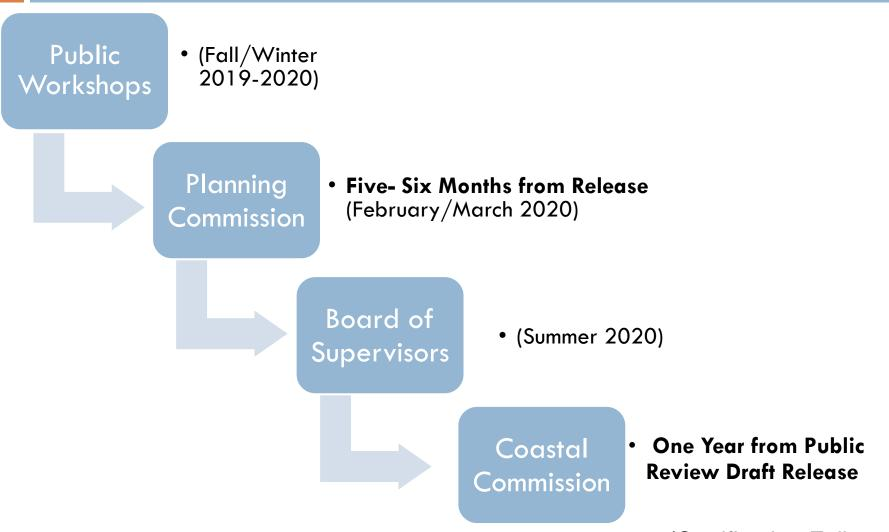
- Project Launch
- 2 Preliminary Draft
- Preliminary Draft (2015) Workshops
- Public Review Draft Release
- 5) Public Review Draft Workshops
- 6) Planning Commission Hearings *February/March 2020
- 7 Board of Supervisors Hearings *Summer 2020
- (8) Coastal Commission Hearings *Fall 2020
- Oertification





From Public Review Draft Release Date

September 25, 2019



(Certification Fall 2020)



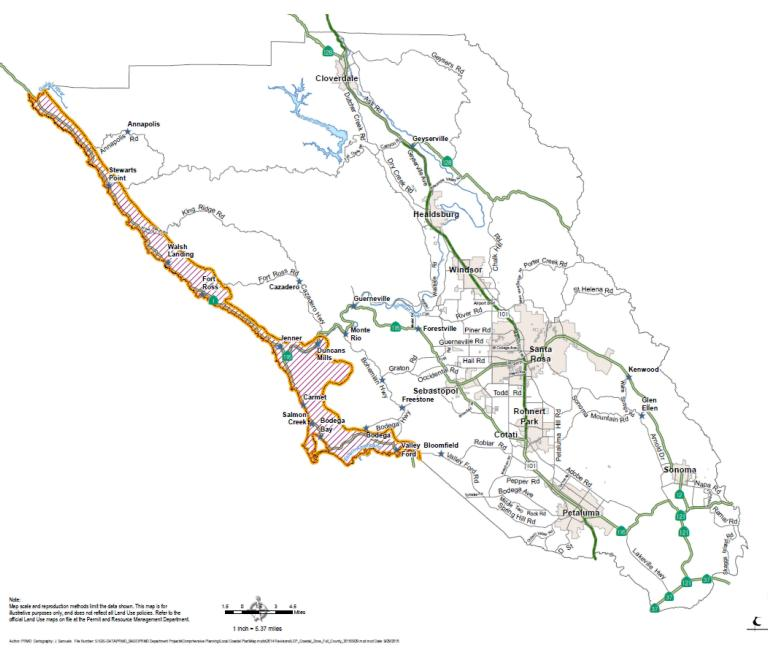
Local Coastal Program

Local Coastal Plan (Part I) Land Use Plan	•	Currently being updated Long-range planning document
Coastal Zoning Code (Part II) Implementation Plan Chapter 26C of the County Code	•	Implements the Local Coastal Plan Not within the scope of update Will be amended as implementation of update Future changes will have separate public outreach
Administrative Manual (Part III)	•	Describes procedures, guidelines, and standards Assists in processing applications for development Not required to be separate document

Local Coastal Plan

- Required for all coastal jurisdictions
- Implements the California Coastal Act
- Allows for local control of most land use decisions

Policies only apply within the Coastal Zone



Local Coastal Plan Coastal Zone Extent

Sonoma Coastal Zone Boundary



Main Arterial —

Community *

Permit and Resource Management Department 2550 Ventura Avenue, Santa Rosa, California 95403 707-565-1900 FAX 707-565-1103







Local Coastal Plan vs Specific Plan

Local Coastal Plan

- Certified by CoastalCommission after local adoption
- Categorical ExclusionOrder by CoastalCommission

Specific/Area Plan

- Adopted by local agency
- Typically requiresEnvironmental ImpactReport

Local Coastal Plan Update Goals

Comply with the provisions of the Coastal Act

Create a modern, up-to-date, web-accessible and easy-to-use document with digital maps

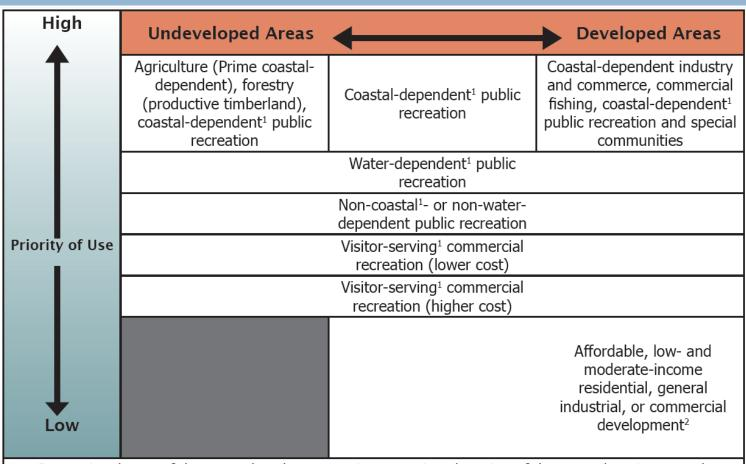
Update information and policies in five key areas:

- Geologic Hazards
- Sea Level Rise
- Water Quality
- Public Access
- Biotic Resources



Local Coastal Program
Permit Sonoma

Implementation of the Coastal Act



- 1 = Recreational uses of the coast that do not require extensive alteration of the natural environment have priority in intertidal and waterfront areas over recreational uses that would result in substantial alteration.
- 2 = Concentration of development policies limit development in rural areas.



2015 Preliminary Draft

- □ Public Workshops: Summer 2015
- □ Agency Review
 - California Coastal Commission



The Public Review Draft of the Local Coastal Plan was prepared based on public and agency input

What we heard in 2015

Principle Uses NO Tasting Rooms in Ag Public Access NO Winery Events Agriculture Resources Sea Level Rise **Less Inland Policies ESHA**

Public Review Draft

- Project was periodically on hold since 2015
 - Staff shortages and changes
 - Sonoma Complex Fire 2017
 - Placed on hold by Board of Supervisors action
- Policy Comparison Tables compare adopted Local
 Coastal Plan (2001) to Public Review Draft policies



Public Review Draft

Revised based on public and agency comments

Updated for current data and references

- Populations Statistics
- Changing Conditions

Re-evaluated applicable General Plan 2020 Policies

Reduced lengthy Coastal Act recitations and formatting

Plan Organization

Introduction

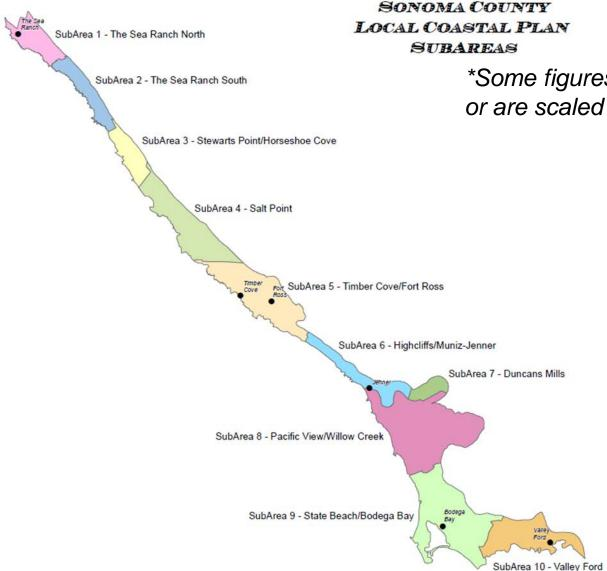
Elements

- 1. Land Use
- 2. Agricultural Resources
- 3. Open Space & Resource Conservation
- 4. Public Access

- 5. Water Resources
- 6. Public Safety
- 7. Circulation & Transit
- 8. Public Facilities & Services
- 9. Noise

Appendices A-j

Figures Organization



*Some figures have multiple subareas or are scaled to provide more detail

Changes from the 2015 Draft

The following slides highlight changes made to each element since the release of the Preliminary Draft in 2015



Land Use Element

- Changes to Land Use categories
 - Remove Land Intensive Agriculture (LIA)
 - No parcels currently zoned LIA or meet criteria
 - Naming Changes
 - Dedicated Open Space
 - Recreation
 - Commercial Fishing
 - Commercial Districts



- Principally Permitted Uses
 - Added Discussion for Coastal Act Consistency

Agricultural Resources Element

Allowed Use	Required Permits			
Grazing, Row Crops	Principally Permitted* "By-Right"			
Vineyard, Orchard	Principally Permitted* Coastal Permit			
Agricultural Processing (e.g., creamery, winery)	Use Permit Coastal Permit			
Agricultural Services (e.g., farm equipment, veterinary)	Use Permit Coastal Permit			
Small-Scale Farm Retail Sales	Coastal Permit			
Farm Stand	Principally Permitted* "By-Right"			
* = Principally Permitted Uses are not appealable to the Coastal Commission				
Non-Agricultural Uses: Only allowed in commercial zones				
Tasting Rooms	Not Allowed			
Other Visitor-Serving Uses (e.g., promotional events, restaurants)	Not Allowed			

Change from 2015

Open-space & Resource Conservation

- Improved ESHA mapping
- Expanded resource protection policies
- Clarified definitions and standards

- Separated guidelines from policies
 - Design Guidelines (Appendix)
 - Habitat Protection Guidelines (Appendix)

Public Safety Element





- Incorporated new data and resources
 - Coastal Erosion and Sea Level Rise
 - Recommendations from Coastal Commission Guidance
- Focused Vulnerability Assessment for Bodega Bay
 - Added recommendations and updated projections


Public Access Element

- New acquisitions added to Public Access Plan
- Visitor Serving Commercial policies moved to Land Use



Other Elements

- Circulation and Transit
 - Changed conditions
 - Emphasis on safety for all users
- Water Resources
 - New data and resources
- Public Facilities and Services
 - Changed conditions new Waste-Water Manual (OWTS)
- □ Noise
 - Clarifications and new data



Discussion/Comment





Next Steps

Bodega Bay

December 14 10 AM - 12 PM Bodega Bay Fire Station Planning Commission

February/March 2020

Monte Rio

January 7
6 PM- 8 PM
Monte Rio Community Center

Coastal MAC: Timber Cove

January 2020 PM Timber Cove

Santa Rosa

January 30 1:15 PM Permit Sonoma Board of Supervisors

Summer 2020

Coastal Commission

Fall 2020

Thank You

Contact: Cecily Condon, Planner

Email: PRMD-LCP-Update@sonoma-county.org

Project Website: sonomacounty.ca.gov/LCP-Update

Phone: (707)565-1958



Local Coastal Program
Permit Sonoma