Permit Sonoma

Sonoma County
Community Wildfire Protection Plan (CWPP)
2023 Update















SONOMA COUNTY COMMUNITY WILDFIRE PROTECTION PLAN 2023 UPDATE

Sonoma County
Permit Sonoma Fire Prevention Division











CWPP Purpose

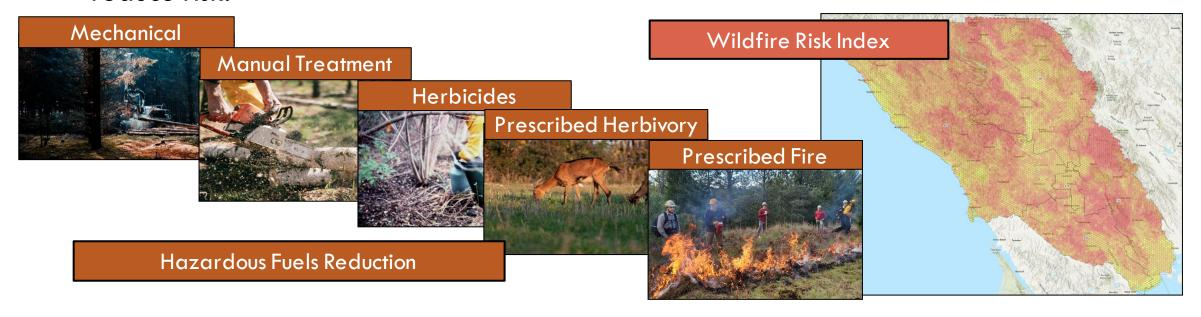
To bring residents, agencies, and organizations together to collaboratively:

- Identify community values, wildfire issues, and risk.
- Prioritize areas and strategies to reduce risk.

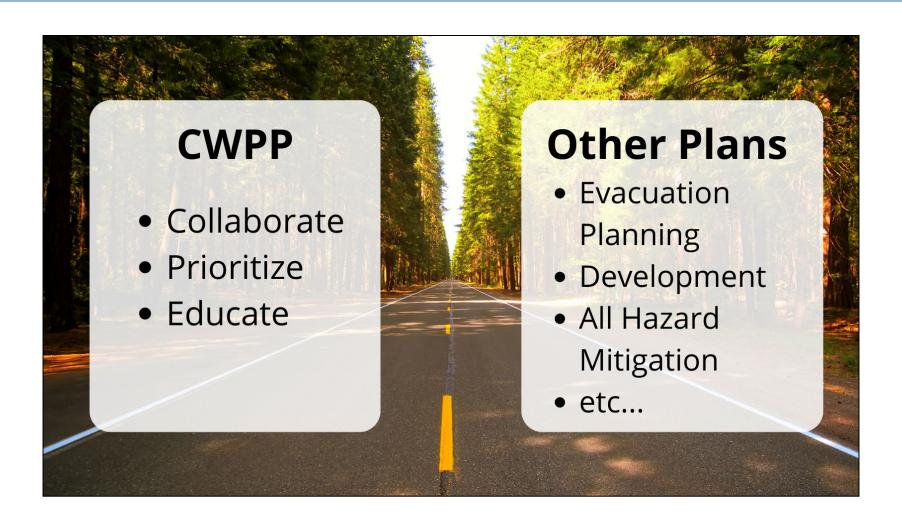




Defensible Space & Structure Hardening

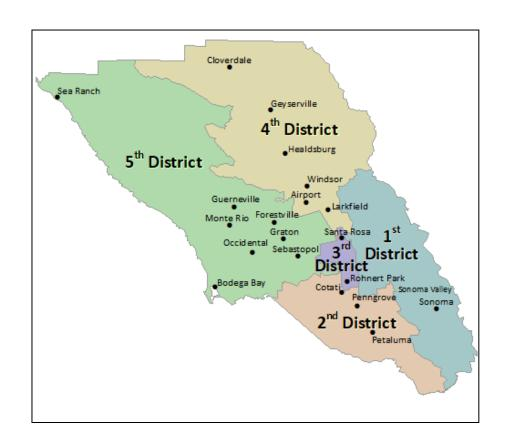


What a CWPP Does



2023 CWPP Update Process

- Steering Committee and agency input
- Community Workshops in all districts
 - Community Values and Risks
- CWPP Draft 1 created
- Community Review Meetings
- Draft 2 created
- Community Review Meetings
- □ Final Draft




Comments & Revision Process

- □ 200+ comments from the public and agencies (Drafts 1 and 2).
- All comments reviewed
- Generally comments involved:
 - Environmental concerns
 - Funding needs
 - Equity
 - Education
 - Implementation
 - The document itself



2023 Sonoma County CWPP

CWPP Document



CWPP Hub Site & Project Entry Portal







What's in the CWPP?

Chapter 1 — About the CWPP

Chapter 2 — Overview of the County of Sonoma: General information about the County

Chapter 3 — Wildfire History, House Outward Risk Reduction Strategies, Preparedness

Chapter 4 — Wildland Ecosystems

Chapter 5 — Wildfire Hazard and Risk Assessments

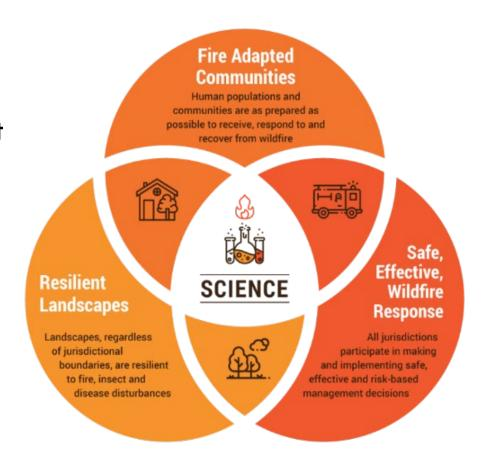
Chapter 6 — Risk Reduction Priorities

Chapter 7 — Prioritization and Implementation

Chapter 8 — Appendices

Chapter 7: Prioritization & Implementation

- Alignment with Federal, State and Local plans
 - CAL FIRE Sonoma-Lake-Napa Unit (LNU)
 Priorities, Insurance, County Plans, CLEE Report
- Prioritization
 - 1. Human life and safety
 - Property (e.g. homes) and critical infrastructure
 - 3. Natural and cultural resources.
- CWPP Project Entry Portal, Project List and Map



About the Hub Site



Sonome County CWPP Hub Site Main CWPP Website Fire Safe Councils and Community Organizations



Welcome to the Sonoma County Community Wildfire Protection Plan (CWPP) Hub Site!

This website is being used to inform and collect feedback on Permit Sonoma's effort to update their Community Wildfire Protection Plan (CWPP). Help us by perusing this site and providing feedback on a Community Base Map. Seroll down for more information or to use our tools.

About the Hub Site

The Hub Site is the active arm of the CWPP.

- . The Project Entry Portal (PEP) where organizations, agencies and landowners can enter projects to be considered for the CWPP Project List.
- . The Wildfire Risk Index Map created for the CWPP.
- . The Project Planning Tool is an awesome mapping resource for project planning. Draw a project area and it will generate important data about risk, population, parcels and more.

 • The CWPP Hub Site is the place that we can post new information about grant opportunities, links to new research, or other learning opportunities.
- Have something you'd like to post to the hub? Let us know!

About the Project Entry Portal and the CWPP Project List

The CWPP Project List provides a central location to list wildfire risk reduction projects. The CWPP Project Entry Portal is where projects can be entered to be screaned for inclusion on the Project List. Having a project listed in a CWPP is a requirement for many grant programs, so it is important to get your project on the list if you are seaking funding. Additionally, projects entered in the portal will create a country-wide view of where projects have been developed, and where projects are needed so that overall trends and needs can be identified. Having the list in place will help to prioritize funding across the county.

The Hub Site is a work in progress, the "living document" of the CWPP. We expect to change and evolve over time. Your feedback is very important to us. If you have questions or suggestions, please email us at

Project Entry Portal and Mapping Resources

Click on the icons below to explore the maps and tools we have created for the CWPP, or to navigate to the Project Entry Portal.

There is great information here! Each application has instructions on how to navigate or use the features in the app.



Sonoma County CWPP Project Entry Portal

Enter Wildfire Risk Reduction Projects to be considered for inclusion on the Sonoma Cou...



Project Planning Tool

Draw prospective project areas in the Project Planning Tool application and be rewarde...



Sonoma County Wildfire Hazard Index

Story map that provides access to and describes the methods used to create the Sonoma.



Sonoma County Wildfire Risk Index

Part of the Sonoma County Community Wildfire Protection Plan (CWPP) Update



Sonoma County Community Base Map

The Sonoma County Community Base Map is a Story Map that guides a user through all th...



Sonoma County Wildfire Risk Index with Fire...

A map showing the Wildfire Risk Index for Sonoma County along with recent fire history.



Evacuation Basic Map -Map

Sonoma County Evacuation Map for Embedded Apps



How To Use This Hub Site

A tutorial on how to use Sonoma County's CWPP Hub Site, Community Base Map, and...

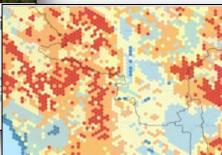


Enter Wildfire Risk Reduction Projects to be considered fo inclusion on the Sonoma Cou



Sonoma County Wildfi Risk Index


Part of the Sonoma Count Community Wildfire Protect Plan (CWPP) Update



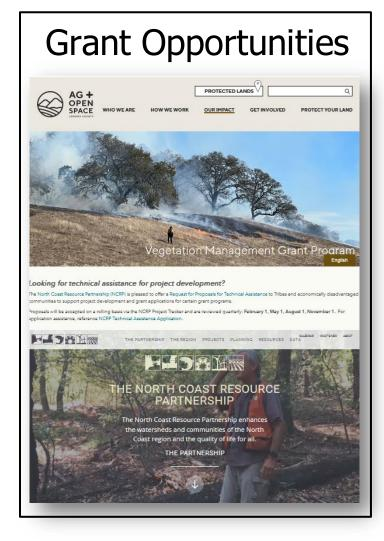
Project Planning Tool


Draw prospective project areas in the Project Planning Tool application and be rewarde...

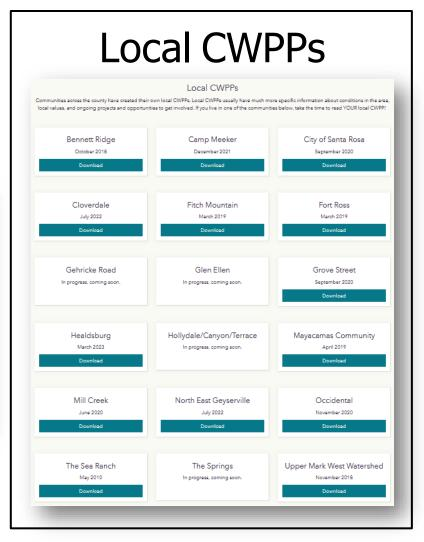
Project Planning Tool—Statistics and Parcel Info!



Hub Site Resources







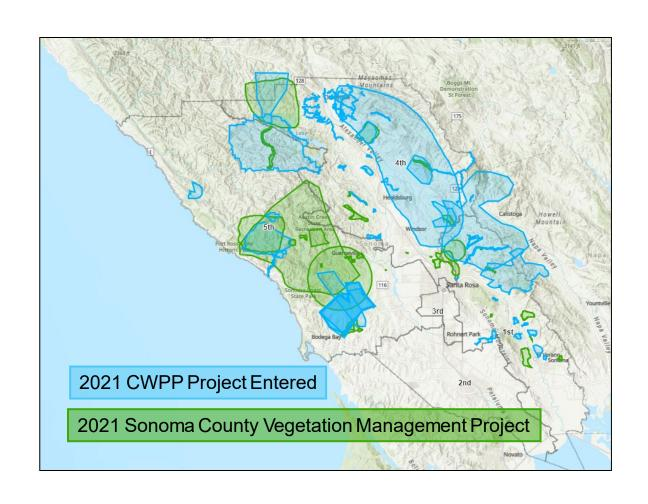
CWPP Project List

- Having projects listed in a CWPP is a requirement for many grant programs.
- The CWPP Project Entry Portal is the place to enter a project to have it listed on the CWPP Project List.
- The CWPP Project List is in Appendix A of the document and on the hub.



CWPP Project Portal and Project List

- □ 2021 projects
- Portal is a work in progress, revisions ongoing based on experience, comments and needs.
 - New survey format
 - Ranking System
 - Public lands
- Screening process added
 - Public lands and Priorities



CWPP Risk Reduction Priorities

- Access & Egress
- Access and Functional Needs and Low Income Communities
- Biomass Utilization
- Capacity Building
- Community Education
- Community Level Planning
- Community Preparedness
- Critical Infrastructure

- Defensible Space
- Ecosystem Health
- □ Fire Service Support
- □ Fuel Breaks
- Ignition Resistant Construction and Retrofit
- Post-Fire Mitigation
- Workforce Development and Training

About the Project Entry Portal (PEP)

Long or Short Survey?

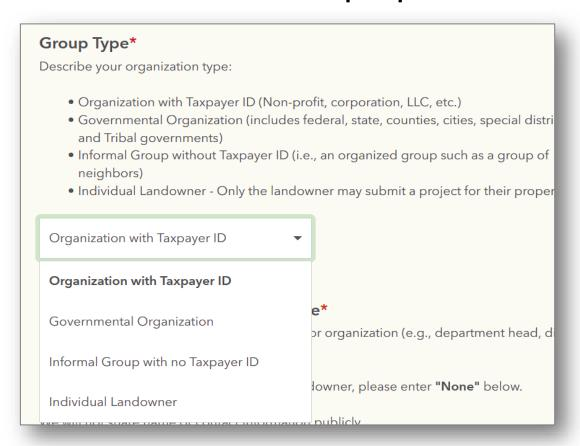
SHORT Survey: Use the short survey if your project is in the concept phase and you have not yet developed specific treatment plans, budget, or defined project boundaries. The short form has fewer questions and should be easier and faster to complete.

For projects that are underway or complete, you may use either the Short Survey or Long Survey,

Short Survey

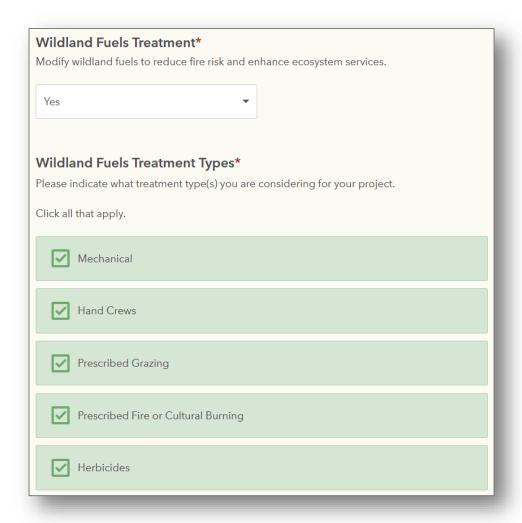
Long Survey - Required for VMGP Proposal

Who can enter projects?

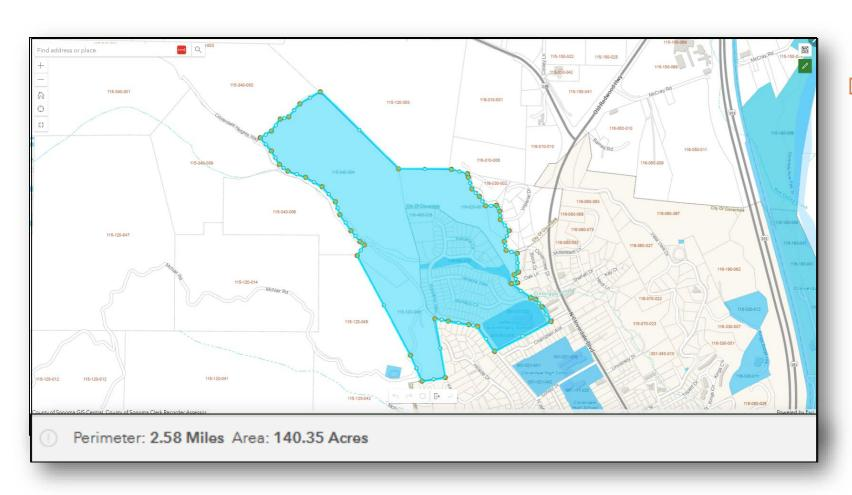


Project and Treatment Types

- Project Types
 - Defensible Space
 - Roadside Fuels Treatment
 - Wildland Fuels Treatment
 - Post-fire Mitigation
 - Harden Structures
 - Critical Infrastructure
 - Community Outreach & Education
 - Planning



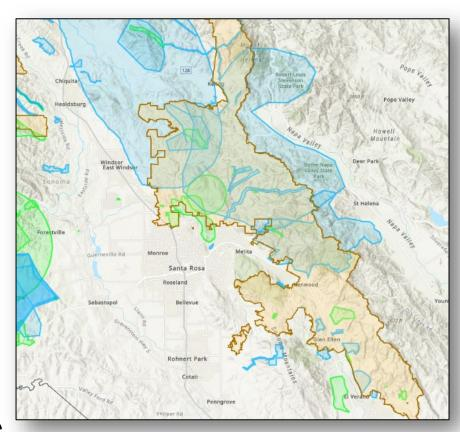
Project Mapping



- GIS Values returned
 - Project Location
 - Supervisor District
 - Project Acres
 - Number of Parcels
 - Number of Structures
 - Public Lands

Why It's Important

- Trend and Gap Analysis
 - Are geographic areas over-or-underrepresented?
 - Large-scale vegetation versus defensible space and structure hardening?
 - Are Access and Functional Needs populations and lowincome areas adequately represented?
- Governor's Wildfire and Forest Resilience
 Taskforce Action Plan:
 - "Increase local and regional governments' capacity to build and maintain a pipeline of forest health and fire prevention projects."
- This process will encourage collaboration, provide for technical assistance.



Next Steps

- Administratively incorporate CWPP into the Sonoma County Annex of the 2021 Sonoma County Multi-Jurisdictional Hazard Mitigation Plan (MJHMP). The MJHMP and CWPP will also be incorporated by reference into the upcoming update of the General Plan Safety Element.
- Continuing project screening and Project List updates.
- Ongoing Hub Site updates:
 - Link to Local CWPPs
 - Add new tools such as Wildfire Resilience Planner as they become available
 - Educational materials, new research...
 - Please let us know if there is something you want to add!
- □ Thank you!

Questions?



